charting the way to vibrant communities

2004年 第1号 volume one 2004





GREEN MAP ATLAS

MAPMAKING STORIES ASIA & NORTH AMERICA • アジア & 北米編







PUNE INDIA
HIROSHIMA JAPAN
ROBESON COUNTY USA
KYOTO JAPAN
TOKYO JAPAN
NEW YORK CITY USA
HAKODATE JAPAN
MILWAUKEE USA
TORONTO CANADA



Green Map Atlas

Mapmaking Stories · Volume One

www.greenatlas.org

in Japanese at www.greenatlas.org/jp



Published in February 2004 by

Green Map® System, Inc.

PO Box 249 New York, NY 10002-0249 USA +1 (212) 674-1631 www.greenmap.org email: info@greenmap.org



Dedicated to promoting sustainability and citizen action in communities around the world through locally-created maps of the natural and cultural environment, Green Map System is a non-profit 501c3 organization. Tax deductible donations are welcome and will benefit Atlas Volume Two and our other community media projects worldwide.

© 2004 Green Map® System, Inc. All rights reserved.

Green Map is a registered trademark of Green Map System, Inc. For copyright ownership of all maps and images, please refer to last page of each Story chapter. It is required that copyright mark and ownership be clearly visible on all copies of the copyrighted material.

ISBN: 0-9749829-1-1 ISSN: 1548-3983



Volume One · Production Credits

An international team collaboratively developed this Atlas, meeting first at our Cape Cod "summit" in August 2003. With resources from each author and advice from the Atlas Task Force (formed at 2002's Global Green Mapmakers Meeting) our Working Group then produced this multimedia publication.

Atlas Working Group*:

*city name = Mapmaker

Dominica Williamson · design director/Cornwall UK Wendy E. Brawer · project manager/GMS founding director/NYC Asako Kondo · information & web designer/GMS Alice Hartley · editor/GMS Rick Conroy · technology programmer Matthew Groshek · information designer/Milwaukee Misako Yomosa · project manager/chief editor in Japan/Kyoto Masahiro Horiuchi · project coordinator in Japan/Tokyo Takashi Hojo · technical manager in Japan/Kyoto Aika Nakashima · Japanese-English translator Chine Hayashi · Japanese-English translator Tai Dang · photo artworker Michael Samuel · logo designer Ben Discoe · open source developer Robert Zuber · development and fundraising Nina Reznick, Esq. · legal advisor David Kupfer · introduction editor Justin Lafontaine · distribution advisor/Toronto Kana Hashimoto · production assistant/GMS

See last page for author bios. Refer to online Atlas Credits for GMS Board members, Atlas advisors and summit participants.

Atlas Supporters:

- Japan-US Community Education and Exchange, in conjunction with Nippon Foundation
- Japan Foundation Center for Global Partnership (New York)
- Gaea Foundation Cape Cod Residency
- Rockefeller Foundation Bellagio Residency

This multimedia publication is available as downloadable PDFs, printed books and on CD-ROM, in English and Japanese. Every effort has been made to facilitate translation and local printing and dissemination. We encourage you to make printed or digital copies of this Atlas, as described on page V. Local re-publishers of Green Map Atlas books and CD-ROMs, and periodicals, books and websites that wish to reproduce the Atlas, in whole or in part, must refer to the legal page at www.greenatlas.org or contact us directly for permission.

Our deep and sincere gratitude goes to Tennen Design Forum and the scores of local project partners, team members and others who collaborated in producing the Atlas. Special thanks to Buckminster Fuller Institute and VTP for pinpointing each featured Atlas community on our cover. Fuller Projection © 2002 Buckminster Fuller Institute and Jim Knighton. We appreciate using the high-resolution scans made for Hiroshima's 2003 Green Map exhibit by Hiroshima Xerox.

The Green Map Atlas was created with Adobe Creative Suite using the Émigré font Tarzana. Read more about the choices made in the Atlas' online Colophon.



Table of Contents

Mapmaking Stories · Volume One www.greenatlas.org



We present these Green Mapmaking Stories in south to north order, lending fresh global balance. Each Story has been given a letter and within each, find this consistent format:

Cover
Introduction ······1
Mapmaking · · · · · 2
Teamwork 3
Economics 4
Assessment • • • • • 5
Conclusion · · · · · 6
Back Cover/Credits

All website references are hotlinked throughout.

Along with many other Atlas resources, on www.greenatlas.org you will find Atlas PDFs in two formats:

72 dpi for on-screen viewing 150 dpi for printing

Introduction A	Atlas III
Using the Atlas Viewing, printing, displaying and emailing the Atlas	Atlas V
Green Mapmaking Stories	
JAKARTA INDONESIA Marco Kusumawijaya — Aikon Foundation Scharting thriving neighborhoods in a teeming metropolis	Story A
PUNE INDIA Anand Upalekar — Nebula Consultants Documenting a rich cultural heritage in central India's Deccan Plateau	Story B
HIROSHIMA JAPAN Shoichiro Sendai — Hiroshima University Framing the concept of Ecopeace through community mapmaking	Story C
ROBESON COUNTY USA Mac Legerton and Patricia Locklear — Center for Community Action	Story D
KYOTO JAPAN Misako Yomosa — Tennen Design Forum Mapping an insider's view of the country's eco-spiritual heart	Story E
TOKYO JAPAN Masahiro Horiuchi — Urban Ecology Tokyo Exploring the capital city's mosaic of districts on cycle and foot	Story F
NEW YORK CITY USA Wendy E. Brawer — Green Map System Trail-blazing with the original Green Map	Story G
HAKODATE JAPAN Yasushi Watanabe — node: 0138 Savoring a slow pace through high-tech mapmaking	Story H
MILWAUKEE USA Matthew Groshek — Education Design Link An art work revealing multiple layers of a Middle American hometown	Story I
TORONTO CANADA Justin Lafontaine — Green Tourism Association Highlighting eco-tourism in the urban environment	Story J
Behind the Stories Choices and Authors	Atlas VI
	Using the Atlas Viewing, printing, displaying and emailing the Atlas Green Mapmaking Stories JAKARTA INDONESIA Marco Kusumawijaya – Aikon Foundation Charting thriving neighborhoods in a teeming metropolis PUNE INDIA Anand Upalekar – Nebula Consultants Documenting a rich cultural heritage in central India's Deccan Plateau HIROSHIMA JAPAN Shoichiro Sendai – Hiroshima University Framing the concept of Ecopeace through community mapmaking ROBESON COUNTY USA Mac Legerton and Patricia Locklear – Center for Community Action Connecting diverse people and places in rural North Carolina KYOTO JAPAN Misako Yomosa – Tennen Design Forum Mapping an insider's view of the country's eco-spiritual heart TOKYO JAPAN Masahiro Horiuchi – Urban Ecology Tokyo Exploring the capital city's mosaic of districts on cycle and foot NEW YORK CITY USA Wendy E. Brawer – Green Map System Trail-blazing with the original Green Map HAKODATE JAPAN Yasushi Watanabe – node:0138 Savoring a slow pace through high-tech mapmaking MILWAUKEE USA Matthew Groshek – Education Design Link An art work revealing multiple layers of a Middle American hometown TORONTO CANADA Justin Lafontaine – Green Tourism Association Highlighting eco-tourism in the urban environment

Welcome to the Green Map Atlas

Mapmaking Stories · Volume One!



"A Green Map gives you back the city — not in someone else's sterile view, but as a riotous living tapestry of human activity."

- Tom Stafford, The Ecologist, UK

ntroducing truly inspiring stories behind the creation of Green Maps, this vibrant Atlas reveals diverse approaches to promoting sustainable communities. In Volume One, Green Map System proudly presents ten exceptional Stories from Asia and North America, the first regions of the world to be spotlighted in this series.

More than just Green Maps, the Atlas brings you voices of local leaders and portraits of each community's unique mapmaking efforts, their motivations, methodologies, key sites and outcomes. You can enjoy this beautifully illustrated PDF anthology by viewing it on your computer screen, printing it to read like a traditional book, making displays and sharing it by email with friends and colleagues. We encourage you to keep and enjoy the entire 88 page Green Map Atlas.

Our objective is to help cultivate healthier hometowns everywhere, and we hope these Stories offer inspiration for yours! This volume is the debut of the multimedia Green Map Atlas series. With the release of high-resolution English and Japanese CD-ROMs in mid-2004, quality Atlas books become printable on demand, anywhere in the world. All Green Mapmakers are provided with copies so they can produce Green Map Atlases locally—an eco-smart approach to publishing that expands our reach and helps support each local map. Over time, Atlas volumes featuring other languages, world regions and themes (such as youth or waterways mapping) will follow, using the open philosophy and template designed for this first volume.

Our dream of creating an Atlas took root at 2002's Global Green Mapmakers Meeting. Instead of a conventional book of maps, we opted to profile map creation and community impacts from a regional perspective.

We discussed our concept with recent grantor Japan–US Community Education and Exchange and thanks to them, Japan Foundation and ten dedicated Mapmakers, Volume One focuses on these Asian and North American communities:



JAKARTA INDONESIA



PUNE INDIA



HIROSHIMA JAPAN



ROBESON COUNTY USA



KYOTO JAPAN



TOKYO JAPAN



NEW YORK CITY USA



HAKODATE JAPAN

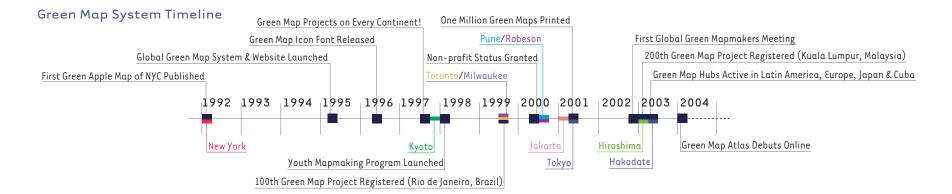


MILWAUKEE USA



TORONTO CANADA





When the Green Map Atlas expanded into a multimedia "eBook" publication, its potential to reach and impact communities instantly multiplied. The Atlas is innovative in several ways:

- Showcasing the mapmaking process, along with the resulting Green Maps
- Illustrating key sites and practicalities to spur related projects
- Encouraging ecologically-sound, decentralized distribution
- · Harmonizing local and global goals
- Encouraging public responses to help shape the project's future

The Atlas is great reading for students, journalists, city planners, community leaders, funders, tourists, map and media enthusiasts, grassroots activists and global citizens — share your copy today!

Explore the Green Map Atlas and www.greenatlas.org's resources. Then, help the project evolve by telling us what you think — we'll be looking to you to help shape and support this project's future!

On the Green Map Atlas website, you will find:

Donation Information
Feedback Survey and Reader Responses
Links to the Atlas in Japanese
Tools for Sharing the Atlas and
Media Resources
Complete Credits and Colophon
Green Map Store — get the Atlas and
your choice of available Green Maps

Since 1995, Green Map System has worked to:

- help citizens of all ages identify, promote and link their communities' ecological and cultural resources
- build inclusive networks that extend civic participation and accelerate progress toward sustainability
- promote model greening efforts underway across the globe
- use the info-web in service of the web-of-life
- celebrate the beauty, brilliance and diversity of Nature, while making our hometowns better, healthier places

Each locally-created Green Map is a fresh perspective encouraging discovery, personal involvement and greener everyday choices through a shared visual language of Green Map Icons. Project funding can be derived from several sources, but all Mapmakers pledge that content is not influenced by sponsors and to do their best to be accurate, fair and inclusive.

Our worldwide movement puts hope on the map. Green Map System's network includes over 250 locally led projects in 42 countries. More than 175 different Green Maps have been published.

On www.greenmap.org, home of the Green Map System: discover links to every Green Map project in the world, Green Map Icon posters in several languages, youth mapmaking tools and an invitation to participate in this community sustainability movement.



Using the Atlas

Mapmaking Stories · Volume One www.greenatlas.org

The Green Map Atlas can be downloaded in two formats:



72 dpi: view on-screen, display and share by email 150 dpi: print books or create exhibits

Follow the color coded directions here, and find answers to many questions and other presentation resources online at www.greenatlas.org

Share the Atlas freely, in the "gift economy" tradition. We ask you for two gifts in return:

- · Give us your feedback by mail, email or via our online survey
- Make a donation to help support the next Green Map Atlas volume and GMS projects worldwide

Thank you for responding in the spirit of this exchange!

If you plan to make more than 6 copies, refer to our online Re-Publication Guidelines and contact us in advance. For high-resolution Atlas CD-ROMs*, printed Atlas books, featured Green Maps and more, visit our online Store or contact a Green Mapmaker in your region of the world.

*The quality of 150 dpi prints will be good. For the very best results, print from the 300 dpi (dots per inch) Atlas CD-ROM.



for VIEWING ON-SCREEN

Viewing on Your Screen

After opening PDF with Adobe Acrobat Reader 5 or higher, click "Control L" for a full screen view. Click again to restore scroll bars and desktop (Mac: "apple L").



Use the magnifier to zoom in on details.

Full Screen View



Use a digital projector to directly display the Atlas PDFs, or import Stories into your presentation for a classroom, conference or community gathering.



Sharing by Email

You are welcome to send the Atlas to your friends and colleagues! Send one Story at a time, unless you know the recipient has a highspeed connection. Please do not deconstruct; send only complete PDFs.



150dpi for PRINTING

Printing Your Copy

The Atlas fits on either A4 or US letter-size paper (recycled, of course!). Color printing is best, or keep it simple with black and white. Our design purposely minimizes toner use to conserve resources and your printer, too. Select "landscape" (horizontal) in your printer's settings. Print on both sides of the sheet (duplex), whenever possible. Test your printer first – you may need to print the Even pages first, then turn the stack over and print the Odd pages.



Print a double sided copy and make sure all the pages are in order (including Atlas cover pages). Then, bind along the left side. 1.5 cm (1/2 inch)from the edge, you can:

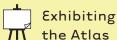
- punch small holes and sew together
- use 3 to 5 staples
- use brads or binder clips
- use a copy shop's binding service
- · bind with a strip of cardboard (download and print the optional spine).

Once bound, your Atlas will become sturdy enough to stand up in a bookcase, be read over and over, and last a long time.









The Atlas can be printed out, mounted and exhibited, so several people can view a single copy. You may want to obtain copies of the featured Green Maps to display, too. Tell us about your exhibit and we will list it with other Atlas events online.



We encourage your creative and **ecological approaches** to binding the Atlas - please share your best ideas with us. Email: atlas@greenmap.org

Consider making a copy for your local library!



Behind the Stories Choices and Authors



With so many exemplary projects in Asia and North America, it was difficult to determine which to include in this first volume. The Atlas Working Group created a decision matrix reflecting our network's diversity and comparing:

- uniqueness of the process/result
- local support and planning for ongoing development
- thoroughness in charting sustainability resources
- contributions to the local community and the Green Map network
- ease of accessing copies of featured Green Maps

Since future volumes will cover other world regions or themes, eventually every great Green Map Story will be featured in the Atlas series. We are grateful for the thoughtful reflections provided by all the Mapmakers introduced here.

Story Authors



Wendy E. Brawer NEW YORK CITY Eco-designer, artist and networker. Happy founding director of Green Map System and creator of the original Green Apple Map.



Matthew Groshek
MILWAUKEE

Amateur beekeeper, information designer and principal of Education Design Link, an information design firm centered on community and sustainable living.



Masahiro Horiuchi TOKYO Initiator of community design projects, teacher at Tama Art University. Studied architecture and urban planning in Japan and United States.



Marco Kusumawijaya JAKARTA

Architect and urban planner by training. As a journalist, Marco covers urban issues in Indonesia.



Justin Lafontaine TORONTO With a BA in Urban Studies from Concordia University, Justin loves travel, community and the environment.



Mac Legerton & Patricia Locklear ROBESON COUNTY Center for Community Action's Executive Director and Director of Sustainable Communities Program, respectively.



Shoichiro Sendai HIROSHIMA Born in Kyoto, currently Hiroshima University Associate Professor of History and Theory of Architectural Landscape Design.



Anand Upalekar
PUNE


Practicing architect, planner and GIS consultant to Pune Municipal Corporation. Trekker and Earth watcher with an unsatiated quest.



Yasushi Watanabe HAKODATE Freelance writer, planning director and chief researcher on future community design at the Collaborative Knowledge Laboratory in his hometown, Hakodate.



Misako Yomosa KYOTO Director of Tennen Design Forum, Co-representative of Green Map Japan and Co-founder of Librairie Gallia Shobo Ltd.



"As a dematerialised product (PDF), a digitised product (CD-ROM) and a locally printed edition, the Atlas enables individuals to access it in the most appropriate way."

— Alastair Fuad-Luke, author of The Eco-Design Handbook, UK





Prospect















B Green Mαp of Pune Green Map of Central Pune

🚅 C Hiroshima Ecopeace Map

D The Prospect Green Map The Red Springs Green Map

E Kyoto Green Μαρ Kyoto Bicycle Map

F Tokyo Nagomi Map Setagaya Green Map

🚅 G Green Apple Μαρ 4 LoMap of Lower Manhattan

H Hakodate Slow Map

The Milwaukee Green Map

The OTHER Map of Toronto









© Green Map® System, Inc. 2004 PO Box 249, New York, NY 10002 USA info@greenmap.org





Inside the Green Map Atlas find 350 photographs and map views, including these Green Maps